

Floor Name	Area (Saimt)	StairCase Parking		Area (Sq.mt.)	(Samt)	Tnmt (No.)
	Area (Sq.mt.)			Resi.	(Sq.mt.)	
Terrace Floor	17.49	17.49	0.00	0.00	0.00	00
Second Floor	33.25	0.00	0.00	33.25	33.25	00
First Floor	33.25	0.00	0.00	33.25	33.25	00
Ground Floor	44.15	0.00	0.00	44.15	44.15	01
Stilt Floor	44.14	0.00	33.96	0.00	10.18	00
Total:	172.28	17.49	33.96	110.65	120.83	01
Total Number of Same Blocks :	1					
Total:	172.28	17.49	33.96	110.65	120.83	01

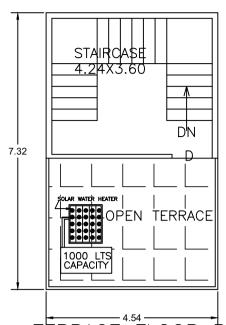
UnitBUA Table for Block :A (RESIDENTIAL)

FLOOR	Name	UnitBUA Type	UnitBUA Area	Carpet Area	No. of Rooms	No. of Tenement
GROUND FLOOR PLAN	SPLIT 1	FLAT	110.64	52.43	3	1
FIRST FLOOR PLAN	SPLIT 1	FLAT	0.00	0.00	2	0
SECOND FLOOR PLAN	SPLIT 1	FLAT	0.00	0.00	2	0
Total:	-	-	110.64	52.43	7	1

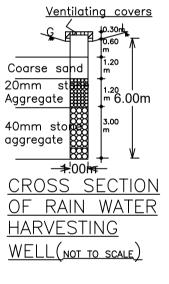
Required Parking(Table 7a)

Block	Туре	Sublico	Area	Ur	iits		Car
Name	туре	SubUse	(Sq.mt.)	Reqd.	Prop.	Reqd./Unit	Reqd.
A (RESIDENTIAL)	Residential	Plotted Resi development	50 - 225	1	-	1	1
	Total :		-	-	-	-	1
Parking Check (Table 7b)							

Vehicle Type	Re	əqd.	Achieved		
venicie i ype	No.	Area (Sq.mt.)	No.	Area (Sq.mt.)	
Car	1	13.75	1	13.75	
Total Car	1	13.75	1	13.75	
TwoWheeler	-	13.75	0	0.00	
Other Parking	-	-	-	20.21	
Total		27.50		33.96	



TERRACE FLOOR PLAN



This Plan Sanction is issued subject to the following conditions

1. Sanction is accorded for the Residential Building at No: 26, , 'D' Block, K.P. Agrahara, Bangalore , Bangalore.

a).Consist of 1Stilt + 1Ground + 2 only. 2.Sanction is accorded for Residential use only. The use of the building shall not be deviated to any other use.

3.33.96 area reserved for car parking shall not be converted for any other purpose. 4.Development charges towards increasing the capacity of water supply, sanitary and power main

has to be paid to BWSSB and BESCOM if any. 5. Necessary ducts for running telephone cables, cubicles at ground level for postal services & space for dumping garbage within the premises shall be provided.

6. The applicant shall INSURE all workmen involved in the construction work against any accident / untoward incidents arising during the time of construction. 7. The applicant shall not stock any building materials / debris on footpath or on roads or on drains.

The debris shall be removed and transported to near by dumping yard. 8. The applicant shall maintain during construction such barricading as considered necessary to prevent dust, debris & other materials endangering the safety of people / structures etc. in

& around the site. 9. The applicant shall plant at least two trees in the premises.

10.Permission shall be obtained from forest department for cutting trees before the commencement of the work. 11.License and approved plans shall be posted in a conspicuous place of the licensed premises. The

building license and the copies of sanctioned plans with specifications shall be mounted on a frame and displayed and they shall be made available during inspections. 12.If any owner / builder contravenes the provisions of Building Bye-laws and rules in force, the Architect / Engineer / Supervisor will be informed by the Authority in the first instance, warned in the second instance and cancel the registration if the same is repeated for the third time.

13. Technical personnel, applicant or owner as the case may be shall strictly adhere to the duties and responsibilities specified in Schedule - IV (Bye-law No. 3.6) under sub section IV-8 (e) to (k). 14. The building shall be constructed under the supervision of a registered structural engineer. 15.On completion of foundation or footings before erection of walls on the foundation and in the case of columnar structure before erecting the columns "COMMENCEMENT CERTIFICATE" shall be obtained. 16.Drinking water supplied by BWSSB should not be used for the construction activity of the building. 17. The applicant shall ensure that the Rain Water Harvesting Structures are provided & maintained in good repair for storage of water for non potable purposes or recharge of ground water at all times

having a minimum total capacity mentioned in the Bye-law 32(a). 18.If any owner / builder contravenes the provisions of Building Bye-laws and rules in force, the authority will inform the same to the concerned registered Architect / Engineers / Supervisor in the first instance, warn in the second instance and cancel the registration of the professional if the same

is repeated for the third time. 19. The Builder / Contractor / Professional responsible for supervision of work shall not shall not materially and structurally deviate the construction from the sanctioned plan, without previous approval of the authority. They shall explain to the owner s about the risk involved in contravention of the provisions of the Act, Rules, Bye-laws, Zoning Regulations, Standing Orders and Policy Orders of the BBMP.

20.In case of any false information, misrepresentation of facts, or pending court cases, the plan sanction is deemed cancelled.

Special Condition as per Labour Department of Government of Karnataka vide ADDENDUM (HosadaagiHoodike) Letter No. LD/95/LET/2013, dated: 01-04-2013 :

1.Registration of

Applicant / Builder / Owner / Contractor and the construction workers working in the construction site with the "Karnataka Building and Other Construction workers Welfare Board"should be strictly adhered to

2. The Applicant / Builder / Owner / Contractor should submit the Registration of establishment and list of construction workers engaged at the time of issue of Commencement Certificate. A copy of the same shall also be submitted to the concerned local Engineer in order to inspect the establishment and ensure the registration of establishment and workers working at construction site or work place. 3. The Applicant / Builder / Owner / Contractor shall also inform the changes if any of the list of workers engaged by him.

4.At any point of time No Applicant / Builder / Owner / Contractor shall engage a construction worker in his site or work place who is not registered with the "Karnataka Building and Other Construction workers Welfare Board".

Note :

1.Accommodation shall be provided for setting up of schools for imparting education to the children o f construction workers in the labour camps / construction sites. 2.List of children of workers shall be furnished by the builder / contractor to the Labour Department

which is mandatory. 3.Employment of child labour in the construction activities strictly prohibited.

4.Obtaining NOC from the Labour Department before commencing the construction work is a must.

5.BBMP will not be responsible for any dispute that may arise in respect of property in question. 6.In case if the documents submitted in respect of property in question is found to be false or

fabricated, the plan sanctioned stands cancelled automatically and legal action will be initiated. The plans are approved in accordance with the acceptance for approval by

the Assistant Director of town planning (WEST) on date:05/05/2020 vide lp number: BBMP/Ad.Com./WST/1348/19-20 subject to terms and conditions laid down along with this building plan approval.

Validity of this approval is two years from the date of issue.

ASSISTANT DIRECTOR OF TOWN PLANNING (WEST

BHRUHAT BENGALURU MAHANAGARA PALIKE

Block USE/SUBUSE Details

_	Block Name	Block Use	Block SubUse	Block Structure	Block Land Use Category
_	A (RESIDENTIAL)	Residential	Plotted Resi development	Bldg upto 11.5 mt. Ht.	R

FAR &Tenement Details

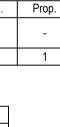
Block	No. of Same Bldg	Total Built Up Area (Sq.mt.)	Deductions (A	vrea in Sq.mt.)	Proposed FAR Area (Sq.mt.)	Total FAR Area (Sq.mt.)	Tnmt (No.)
			StairCase	Parking	Resi.		
A (RESIDENTIAL)	1	172.28	17.49	33.96	110.65	120.83	01
Grand Total:	1	172.28	17.49	33.96	110.65	120.83	1.00

AREA STATEMENT (BBMP) VERSIO PROJECT DETAIL: Version Authority: BBMP Plot Use Inward_No: Plot Sub BBMP/Ad.Com./WST/1348/19-20 Plot Sub Application Type: Suvarna Parvangi Land Us Proposal Type: Building Permission Plot/Sub Nature of Sanction: New Khata Na Location: Ring-II Locality / Building Line Specified as per Z.R: NA Zone: West Ward: Ward-121 Planning District: 212-Vijayanagar AREA DETAILS: AREA OF PLOT (Minimum) AREA OF PLOT (Minimum) (A)		COLOR	INDEX
PROPOSED WORK (C EXISTING (To be reta EXISTING (To be demAREA STATEMENT (BBMP)VERSIO VERSIOPROJECT DETAIL:Authority: BBMPAuthority: BBMPPlot UseInward_No: BBMP/Ad.Com./WST/1348/19-20Plot SubApplication Type: Suvarna ParvangiLand UsProposal Type: Building PermissionPlot/SubNature of Sanction: NewKhata NeLocation: Ring-IILocality /Building Line Specified as per Z.R: NAZone: WestWard: Ward-121Planning District: 212-VijayanagarAREA OF PLOT (Minimum)(A)NET AREA OF PLOT (Minimum)(A)NET AREA OF PLOT (Mommun)(A)OVERAGE CHECKPermissible Coverage area (75.00 %)Proposed Coverage Area (63.09 %)Achieved Net coverage area (63.09 %)Achieved Net coverage area left (11.91 %)FAR CHECKPermissible F.A.R. as per zoning regulation 2Additional F.A.R within Ring I and II (for amaAllowable TDR Area (60% of Perm.FAR)Premium FAR for Plot within Impact Zone (-)Total Perm. FAR area (2.14)Residential FAR (91.57%)Proposed FAR AreaAchieved Net FAR Area (1.73)Balance FAR Area (0.42)BUILT UP AREA CHECKProposed BuiltUp Area		PLOT BOL	INDARY
EXISTING (To be reta EXISTING (To be dem AREA STATEMENT (BBMP) VERSIO PROJECT DETAIL: Authority: BBMP Authority: BBMP Plot Use Inward_No: Plot Sub BBMP/Ad.Com./WST/1348/19-20 Plot Sub Application Type: Building Permission Plot/Sub Nature of Sanction: New Khata Na Location: Ring-II Locality / Building Line Specified as per Z.R: NA Zone: West Ward: Ward-121 Planning District: 212-Vijayanagar AREA OF PLOT (Minimum) (A) NET AREA OF PLOT (Minimum) (A) NET AREA OF PLOT (Minimum) (A) NET AREA OF PLOT (Minimum) (A) Permissible Coverage area (63.09 %) Achieved Net coverage area (63.09 %) Achieved Net coverage area (63.09 %) Balance coverage area left (11.91 %) FAR CHECK Permissible F.A.R. as per zoning regulation 2 Additional F.A.R within Ring I and II (for ama Allowable TDR Area (60% of Perm.FAR) Premium FAR for Plot within Impact Zone (-) Total Perm. FAR area (2.14) Residential FAR (91.57%) Proposed FAR Area Achieved Net FAR Area (1.73) B		ABUTTING	ROAD
EXISTING (To be reta EXISTING (To be dem AREA STATEMENT (BBMP) VERSIO PROJECT DETAIL: Authority: BBMP Authority: BBMP Plot Use Inward_No: Plot Sub BBMP/Ad.Com./WST/1348/19-20 Plot Sub Application Type: Building Permission Plot/Sub Nature of Sanction: New Khata Na Location: Ring-II Locality / Building Line Specified as per Z.R: NA Zone: West Ward: Ward-121 Planning District: 212-Vijayanagar AREA OF PLOT (Minimum) (A) NET AREA OF PLOT (Minimum) (A) NET AREA OF PLOT (Minimum) (A) NET AREA OF PLOT (Minimum) (A) Permissible Coverage area (63.09 %) Achieved Net coverage area (63.09 %) Achieved Net coverage area (63.09 %) Balance coverage area left (11.91 %) FAR CHECK Permissible F.A.R. as per zoning regulation 2 Additional F.A.R within Ring I and II (for ama Allowable TDR Area (60% of Perm.FAR) Premium FAR for Plot within Impact Zone (-) Total Perm. FAR area (2.14) Residential FAR (91.57%) Proposed FAR Area Achieved Net FAR Area (1.73) B		PROPOSE	D WORK (
EXISTING (To be demAREA STATEMENT (BBMP)VERSIOPROJECT DETAIL:Authority: BBMPAuthority: BBMPPlot UseInward_No:Plot SubBBMP/Ad.Com./WST/1348/19-20Plot SubApplication Type: Suvarna ParvangiLand UsProposal Type: Building PermissionPlot/SubNature of Sanction: NewKhata NaLocation: Ring-IILocality /Building Line Specified as per Z.R: NAZone: WestWard: Ward-121Planning District: 212-VijayanagarAREA OF PLOT (Minimum)(A)NET AREA OF PLOT (Minimum)(A)NET AREA OF PLOT (Minimum)(A)OVERAGE CHECKPermissible Coverage area (63.09 %)Achieved Net coverage area (63.09 %)Achieved Net coverage area (63.09 %)Balance coverage area left (11.91 %)FAR CHECKPermissible F.A.R. as per zoning regulation 2Additional F.A.R within Ring I and II (for amaAllowable TDR Area (60% of Perm.FAR)Premium FAR for Plot within Impact Zone (-)Total Perm. FAR area (2.14)Residential FAR (91.57%)Proposed FAR AreaAchieved Net FAR Area (1.73)Balance FAR Area (0.42)BUILT UP AREA CHECKProposed BuiltUp Area			
AREA STATEMENT (BBMP) VERSIO PROJECT DETAIL: Authority: BBMP Plot Use Authority: BBMP Plot Sub Inward_No: Plot Sub Application Type: Suvarna Parvangi Land Us Proposal Type: Building Permission Plot/Sub Nature of Sanction: New Khata Na Location: Ring-II Locality // Building Line Specified as per Z.R: NA Zone: West Ward: Ward-121 Planning District: 212-Vijayanagar PREA OF PLOT (Minimum) (A) NET AREA OF PLOT (Minimum) (A) NET AREA OF PLOT (A-Dedu COVERAGE CHECK Permissible Coverage area (63.09 %) Proposed Coverage Area (63.09 %) Achieved Net coverage area (63.09 %) Achieved Net coverage area left (11.91 %) FAR CHECK Permissible F.A.R. as per zoning regulation 2 Additional F.A.R within Ring I and II (for ama Allowable TDR Area (60% of Perm.FAR) Premium FAR for Plot within Impact Zone (-) Total Perm. FAR area (2.14) Residential FAR (91.57%) Proposed FAR Area Achieved Net FAR Area (1.73) Balance FAR Area (0.42) BUILT UP AREA CHECK Proposed BuiltUp Area <td></td> <td></td> <td></td>			
PROJECT DETAIL:Authority: BBMPPlot UseInward_No:Plot SubBBMP/Ad.Com./WST/1348/19-20Plot SubApplication Type: Suvarna ParvangiLand UsProposal Type: Building PermissionPlot/SubNature of Sanction: NewKhata NaLocation: Ring-IILocality /Building Line Specified as per Z.R: NAZone: WestWard: Ward-121Planning District: 212-VijayanagarAREA DETAILS:AREA OF PLOT (Minimum)AREA OF PLOT (Minimum)(A)NET AREA OF PLOT (Minimum)(A)NET AREA OF PLOT (Minimum)(A)Permissible Coverage area (75.00 %)Proposed Coverage Area (63.09 %)Achieved Net coverage area (63.09 %)Achieved Net coverage area (63.09 %)Balance coverage area left (11.91 %)FAR CHECKPermissible F.A.R. as per zoning regulation 2Additional F.A.R within Ring I and II (for amaAllowable TDR Area (60% of Perm.FAR)Premium FAR for Plot within Impact Zone (-)Total Perm. FAR area (2.14)Residential FAR (91.57%)Proposed FAR AreaAchieved Net FAR Area (1.73)Balance FAR Area (0.42)BUILT UP AREA CHECKProposed BuiltUp Area			VERSIO
Authority: BBMPPlot UseInward_No:Plot SubBBMP/Ad.Com./WST/1348/19-20Plot SubApplication Type: Suvarna ParvangiLand UsProposal Type: Building PermissionPlot/SubNature of Sanction: NewKhata NaLocation: Ring-IILocality /Building Line Specified as per Z.R: NAZone: WestWard: Ward-121Planning District: 212-VijayanagarAREA DETAILS:AREA OF PLOT (Minimum)(A)NET AREA OF PLOT(A-DeduCOVERAGE CHECKPermissible Coverage area (63.09 %)Achieved Net coverage area (63.09 %)Achieved Net coverage area (63.09 %)Achieved Net Coverage area left (11.91 %)FAR CHECKPremium FAR for Plot within Ring I and II (for amaAllowable TDR Area (60% of Perm.FAR)Premium FAR for Plot within Impact Zone (-)Total Perm. FAR area (2.14)Residential FAR (91.57%)Proposed FAR AreaAchieved Net FAR	AREA STATEMENT (BBMP)		VERSIO
Inward_No: BBMP/Ad.Com./WST/1348/19-20Plot SubApplication Type: Building PermissionPlot/SubNature of Sanction: NewKhata Nature of Sanction: NewLocation: Ring-IILocality /Building Line Specified as per Z.R: NAZone: WestWard: Ward-121Planning District: 212-VijayanagarAREA DETAILS:AREA OF PLOT (Minimum)AREA OF PLOT (Minimum)(A)NET AREA OF PLOT(A-DeduCOVERAGE CHECKPermissible Coverage area (75.00 %)Proposed Coverage Area (63.09 %)Achieved Net coverage area (63.09 %)Balance coverage area left (11.91 %)FAR CHECKPermissible F.A.R. as per zoning regulation 2Additional F.A.R within Ring I and II (for amal Allowable TDR Area (60% of Perm.FAR)Premium FAR for Plot within Impact Zone (-)Total Perm. FAR area (2.14)Residential FAR (91.57%)Proposed FAR AreaAchieved Net FAR Area (1.73)Balance FAR Area (0.42)BUILT UP AREA CHECKProposed BuiltUp Area	PROJECT DETAIL:		
BBMP/Ad.Com./WST/1348/19-20Pfot SubApplication Type: Building PermissionPlot/SubNature of Sanction: NewKhata NaLocation: Ring-IILocality /Building Line Specified as per Z.R: NAZone: WestWard: Ward-121Planning District: 212-VijayanagarAREA DETAILS:AREA OF PLOT (Minimum)AREA OF PLOT (Minimum)(A)NET AREA OF PLOT(A-DeduCOVERAGE CHECKPermissible Coverage area (75.00 %)Proposed Coverage Area (63.09 %)Achieved Net coverage area (63.09 %)Balance coverage area left (11.91 %)FAR CHECKPermissible F.A.R. as per zoning regulation 2Additional F.A.R within Ring I and II (for amalAllowable TDR Area (60% of Perm.FAR)Premium FAR for Plot within Impact Zone (-)Total Perm. FAR area (2.14)Residential FAR (91.57%)Proposed FAR AreaAchieved Net FAR Area (0.42)BUILT UP AREA CHECKProposed BuiltUp Area	Authority: BBMP		Plot Use
Application Type: Suvarna ParvangiLand UsProposal Type: Building PermissionPlot/SubNature of Sanction: NewKhata NaLocation: Ring-IILocality /Building Line Specified as per Z.R: NAZone: WestWard: Ward-121Planning District: 212-VijayanagarAREA DETAILS:AREA OF PLOT (Minimum)AREA OF PLOT (Minimum)(A)NET AREA OF PLOT(A-DeduCOVERAGE CHECKPermissible Coverage area (75.00 %)Proposed Coverage Area (63.09 %)Achieved Net coverage area (63.09 %)Balance coverage area left (11.91 %)FAR CHECKPermissible F.A.R. as per zoning regulation 2Additional F.A.R within Ring I and II (for amaAllowable TDR Area (60% of Perm.FAR)Premium FAR for Plot within Impact Zone (-)Total Perm. FAR area (2.14)Residential FAR (91.57%)Proposed FAR AreaAchieved Net FAR Area (0.42)BUILT UP AREA CHECKProposed BuiltUp Area	_)	Plot Sub
Proposal Type: Building PermissionPlot/SubNature of Sanction: NewKhata NaLocation: Ring-IILocality /Building Line Specified as per Z.R: NAZone: WestWard: Ward-121Planning District: 212-VijayanagarAREA DETAILS:AREA OF PLOT (Minimum)AREA OF PLOT (Minimum)(A)NET AREA OF PLOT (Minimum)(A)OVERAGE CHECKPermissible Coverage area (75.00 %)Proposed Coverage Area (63.09 %)Achieved Net coverage area (63.09 %)Balance coverage area left (11.91 %)FAR CHECKPermissible F.A.R. as per zoning regulation 2Additional F.A.R within Ring I and II (for amaAllowable TDR Area (60% of Perm.FAR)Premium FAR for Plot within Impact Zone (-)Total Perm. FAR area (2.14)Residential FAR (91.57%)Proposed FAR AreaAchieved Net FAR Area (0.42)BUILT UP AREA CHECKProposed BuiltUp Area			Land Us
Nature of Sanction: New Khata Nature of Sanction: Ring-II Locality / Building Line Specified as per Z.R: NA Locality / Zone: West Image: Colored structure Locality / Ward: Ward-121 Image: Colored structure Locality / Planning District: 212-Vijayanagar AREA DETAILS: AREA OF PLOT (Minimum) (A) NET AREA OF PLOT (Minimum) (A) NET AREA OF PLOT (A-Dedu COVERAGE CHECK Permissible Coverage area (75.00 %) Proposed Coverage area (63.09 %) Achieved Net coverage area (63.09 %) Achieved Net coverage area (63.09 %) Balance coverage area left (11.91 %) FAR CHECK Permissible F.A.R. as per zoning regulation 2 Additional F.A.R within Ring I and II (for amal Allowable TDR Area (60% of Perm.FAR) Premium FAR for Plot within Impact Zone (-) Total Perm. FAR area (2.14) Residential FAR (91.57%) Proposed FAR Area Achieved Net FAR Area (1.73) Balance FAR Area (0.42) BUILT UP AREA CHECK Proposed BuiltUp Area		-	Plot/Sub
Location: Ring-IILocality /Building Line Specified as per Z.R: NAZone: WestZone: WestImage: Specified as per Z.R: NAWard: Ward-121Image: Specified as per Z.R: NAPlanning District: 212-VijayanagarAREA DETAILS:AREA OF PLOT (Minimum)(A)NET AREA OF PLOT (Minimum)(A)OVERAGE CHECKImage: Specified as per 2000 %)Permissible Coverage area (75.00 %)Proposed Coverage Area (63.09 %)Achieved Net coverage area (63.09 %)Balance coverage area left (11.91 %)FAR CHECKPermissible F.A.R. as per zoning regulation 2Additional F.A.R within Ring I and II (for amal Allowable TDR Area (60% of Perm.FAR)Premium FAR for Plot within Impact Zone (-)Total Perm. FAR area (2.14)Residential FAR (91.57%)Proposed FAR AreaAchieved Net FAR Area (0.42)BUILT UP AREA CHECKProposed BuiltUp Area			Khata No
Building Line Specified as per Z.R: NA Zone: West Ward: Ward-121 Planning District: 212-Vijayanagar AREA DETAILS: AREA OF PLOT (Minimum) (A) NET AREA OF PLOT (Minimum) (A) NET AREA OF PLOT (Minimum) (A) NET AREA OF PLOT (A-Dedu COVERAGE CHECK Permissible Coverage area (75.00 %) Proposed Coverage Area (63.09 %) Achieved Net coverage area (63.09 %) Achieved Net coverage area (63.09 %) Balance coverage area left (11.91 %) FAR CHECK Permissible F.A.R. as per zoning regulation 2 Additional F.A.R within Ring I and II (for amal Allowable TDR Area (60% of Perm.FAR) Premium FAR for Plot within Impact Zone (-) Total Perm. FAR area (2.14) Residential FAR (91.57%) Proposed FAR Area Achieved Net FAR Area (1.73) Balance FAR Area (0.42) BUILT UP AREA CHECK Proposed BuiltUp Area			Locality
Ward: Ward-121 Planning District: 212-Vijayanagar AREA DETAILS: AREA OF PLOT (Minimum) (A) NET AREA OF PLOT (Minimum) (A) NET AREA OF PLOT (Minimum) (A) NET AREA OF PLOT (A-Dedu COVERAGE CHECK Permissible Coverage area (75.00 %) Proposed Coverage Area (63.09 %) Achieved Net coverage area (63.09 %) Achieved Net coverage area (63.09 %) Balance coverage area (63.09 %) Balance coverage area left (11.91 %) FAR CHECK Permissible F.A.R. as per zoning regulation 2 Additional F.A.R within Ring I and II (for amal Allowable TDR Area (60% of Perm.FAR) Premium FAR for Plot within Impact Zone (-) Total Perm. FAR area (2.14) Residential FAR (91.57%) Proposed FAR Area Achieved Net FAR Area (1.73) Balance FAR Area (0.42) BUILT UP AREA CHECK Proposed BuiltUp Area	Building Line Specified as per Z.F	r: NA	
Planning District: 212-Vijayanagar AREA DETAILS: AREA OF PLOT (Minimum) (A) NET AREA OF PLOT (A-Dedu COVERAGE CHECK Permissible Coverage area (75.00 %) Proposed Coverage Area (63.09 %) Achieved Net coverage area (63.09 %) Achieved Net coverage area left (11.91 %) Balance coverage area left (11.91 %) FAR CHECK Permissible F.A.R. as per zoning regulation 2 Additional F.A.R within Ring I and II (for amal Allowable TDR Area (60% of Perm.FAR) Premium FAR for Plot within Impact Zone (-) Total Perm. FAR area (2.14) Residential FAR (91.57%) Proposed FAR Area Achieved Net FAR Area (0.42) BUILT UP AREA CHECK	Zone: West		
AREA DETAILS: AREA OF PLOT (Minimum) (A) NET AREA OF PLOT (A-Dedu COVERAGE CHECK Permissible Coverage area (75.00 %) Proposed Coverage Area (63.09 %) Achieved Net coverage area (63.09 %) Achieved Net coverage area (63.09 %) Balance coverage area left (11.91 %) FAR CHECK Permissible F.A.R. as per zoning regulation 2 Additional F.A.R within Ring I and II (for amal Allowable TDR Area (60% of Perm.FAR) Premium FAR for Plot within Impact Zone (-) Total Perm. FAR area (2.14) Residential FAR (91.57%) Proposed FAR Area Achieved Net FAR Area (0.42) BUILT UP AREA CHECK	Ward: Ward-121		
AREA OF PLOT (Minimum) (A) NET AREA OF PLOT (A-Dedu COVERAGE CHECK Permissible Coverage area (75.00 %) Proposed Coverage Area (63.09 %) Achieved Net coverage area (63.09 %) Achieved Net coverage area (63.09 %) Balance coverage area left (11.91 %) FAR CHECK Permissible F.A.R. as per zoning regulation 2 Additional F.A.R within Ring I and II (for amal Allowable TDR Area (60% of Perm.FAR) Premium FAR for Plot within Impact Zone (-) Total Perm. FAR area (2.14) Residential FAR (91.57%) Proposed FAR Area Achieved Net FAR Area (1.73) Balance FAR Area (0.42) BUILT UP AREA CHECK	Planning District: 212-Vijayanaga	r	
NET AREA OF PLOT (A-Dedu COVERAGE CHECK Permissible Coverage area (75.00 %) Proposed Coverage Area (63.09 %) Achieved Net coverage area (63.09 %) Achieved Net coverage area (63.09 %) Balance coverage area left (11.91 %) FAR CHECK Permissible F.A.R. as per zoning regulation 2 Additional F.A.R. within Ring I and II (for amal Allowable TDR Area (60% of Perm.FAR) Premium FAR for Plot within Impact Zone (-) Total Perm. FAR area (2.14) Residential FAR (91.57%) Proposed FAR Area Achieved Net FAR Area (1.73) Balance FAR Area (0.42) BUILT UP AREA CHECK Proposed BuiltUp Area	AREA DETAILS:		
COVERAGE CHECK Permissible Coverage area (75.00 %) Proposed Coverage Area (63.09 %) Achieved Net coverage area (63.09 %) Balance coverage area left (11.91 %) FAR CHECK Permissible F.A.R. as per zoning regulation 2 Additional F.A.R within Ring I and II (for ama Allowable TDR Area (60% of Perm.FAR) Premium FAR for Plot within Impact Zone (-) Total Perm. FAR area (2.14) Residential FAR (91.57%) Proposed FAR Area Achieved Net FAR Area (1.73) Balance FAR Area (0.42) BUILT UP AREA CHECK Proposed BuiltUp Area	AREA OF PLOT (Minimum)		(A)
Permissible Coverage area (75.00 %) Proposed Coverage Area (63.09 %) Achieved Net coverage area (63.09 %) Balance coverage area left (11.91 %) FAR CHECK Permissible F.A.R. as per zoning regulation 2 Additional F.A.R within Ring I and II (for amal Allowable TDR Area (60% of Perm.FAR) Premium FAR for Plot within Impact Zone (-) Total Perm. FAR area (2.14) Residential FAR (91.57%) Proposed FAR Area Achieved Net FAR Area (1.73) Balance FAR Area (0.42) BUILT UP AREA CHECK	NET AREA OF PLOT		(A-Dedu
Proposed Coverage Area (63.09 %) Achieved Net coverage area (63.09 %) Balance coverage area left (11.91 %) FAR CHECK Permissible F.A.R. as per zoning regulation 2 Additional F.A.R within Ring I and II (for ama Allowable TDR Area (60% of Perm.FAR) Premium FAR for Plot within Impact Zone (-) Total Perm. FAR area (2.14) Residential FAR (91.57%) Proposed FAR Area Achieved Net FAR Area (1.73) Balance FAR Area (0.42) BUILT UP AREA CHECK Proposed BuiltUp Area	COVERAGE CHECK		
Achieved Net coverage area (63.09 %) Balance coverage area left (11.91 %) FAR CHECK Permissible F.A.R. as per zoning regulation 2 Additional F.A.R. within Ring I and II (for amal Allowable TDR Area (60% of Perm.FAR) Premium FAR for Plot within Impact Zone (-) Total Perm. FAR area (2.14) Residential FAR (91.57%) Proposed FAR Area Achieved Net FAR Area (1.73) Balance FAR Area (0.42) BUILT UP AREA CHECK Proposed BuiltUp Area			,
Balance coverage area left (11.91 %) FAR CHECK Permissible F.A.R. as per zoning regulation 2 Additional F.A.R within Ring I and II (for amal Allowable TDR Area (60% of Perm.FAR) Premium FAR for Plot within Impact Zone (-) Total Perm. FAR area (2.14) Residential FAR (91.57%) Proposed FAR Area Achieved Net FAR Area (1.73) Balance FAR Area (0.42) BUILT UP AREA CHECK Proposed BuiltUp Area			,
FAR CHECK Permissible F.A.R. as per zoning regulation 2 Additional F.A.R within Ring I and II (for amal Allowable TDR Area (60% of Perm.FAR) Premium FAR for Plot within Impact Zone (-) Total Perm. FAR area (2.14) Residential FAR (91.57%) Proposed FAR Area Achieved Net FAR Area (1.73) Balance FAR Area (0.42) BUILT UP AREA CHECK Proposed BuiltUp Area		• •	,
Permissible F.A.R. as per zoning regulation 2 Additional F.A.R within Ring I and II (for ama Allowable TDR Area (60% of Perm.FAR) Premium FAR for Plot within Impact Zone (-) Total Perm. FAR area (2.14) Residential FAR (91.57%) Proposed FAR Area Achieved Net FAR Area (1.73) Balance FAR Area (0.42) BUILT UP AREA CHECK Proposed BuiltUp Area	Balance coverage	area left (11.91	%)
Additional F.A.R within Ring I and II (for ama Allowable TDR Area (60% of Perm.FAR) Premium FAR for Plot within Impact Zone (-) Total Perm. FAR area (2.14) Residential FAR (91.57%) Proposed FAR Area Achieved Net FAR Area (1.73) Balance FAR Area (0.42) BUILT UP AREA CHECK Proposed BuiltUp Area			
Allowable TDR Area (60% of Perm.FAR) Premium FAR for Plot within Impact Zone (-) Total Perm. FAR area (2.14) Residential FAR (91.57%) Proposed FAR Area Achieved Net FAR Area (1.73) Balance FAR Area (0.42) BUILT UP AREA CHECK Proposed BuiltUp Area			-
Premium FAR for Plot within Impact Zone (-) Total Perm. FAR area (2.14) Residential FAR (91.57%) Proposed FAR Area Achieved Net FAR Area (1.73) Balance FAR Area (0.42) BUILT UP AREA CHECK Proposed BuiltUp Area			
Total Perm. FAR area (2.14) Residential FAR (91.57%) Proposed FAR Area Achieved Net FAR Area (1.73) Balance FAR Area (0.42) BUILT UP AREA CHECK Proposed BuiltUp Area			
Residential FAR (91.57%) Proposed FAR Area Achieved Net FAR Area (1.73) Balance FAR Area (0.42) BUILT UP AREA CHECK Proposed BuiltUp Area			ct Zone(-)
Proposed FAR Area Achieved Net FAR Area (1.73) Balance FAR Area (0.42) BUILT UP AREA CHECK Proposed BuiltUp Area		, ,	
Achieved Net FAR Area (1.73) Balance FAR Area (0.42) BUILT UP AREA CHECK Proposed BuiltUp Area		,	
Balance FAR Area (0.42) BUILT UP AREA CHECK Proposed BuiltUp Area			
BUILT UP AREA CHECK Proposed BuiltUp Area		, ,	
Proposed BuiltUp Area		(0.42)	
Achieved BuiltUp Area			
	Achieved BuiltUp A	Area	

Approval Date Payment Details

Sr No.	Challan	Receipt
51 110.	Number	Number
1	BBMP/46822/CH/19-20	BBMP/46822/CH/19
	No.	
	1	

[COLOR PLOT BOI	JNDARY				SCALE		
	EXISTING	G ROAD ED WORK (COVI (To be retained) (To be demolish						
INT (BBMP)		VERSION NO						
IL: <u>NST/1348/19-20</u> Suvarna Parvar uilding Permissio	ngi	Land Use Zor Plot/Sub Plot	Plotted Resi dev ne: Residential (N No.: No: 26,	lain)				
n: New ecified as per Z.R	R: NA		s per Khata Extra eet of the property	ct): 31-24-26. /: 'D' Block, K.P. A	grahara, Bangalo	re		
212-Vijayanagar								
SQ.MT. (Minimum) (A) 69.97 PLOT (A-Deductions) 69.97 IECK						69.97		
HECK 52.48 missible Coverage area (75.00 %) 52.48 posed Coverage Area (63.09 %) 44.15								
hieved Net cover lance coverage a						44.15 8.33		
ditional F.A.R within Ring I and II (for amalgamated plot -)0.00owable TDR Area (60% of Perm.FAR)0.00emium FAR for Plot within Impact Zone (-)0.00tal Perm. FAR area (2.14)150.00					150.00 0.00 0.00 0.00 150.00			
sidential FAR (9 oposed FAR Area	1.57%)					110.64 120.82		
hieved Net FAR lance FAR Area	, ,					120.82 29.18		
						172.28 172.28		
: 05/05/2020 11:56:33 AM								
ls								
Challan Number /P/46822/CH/19-	N	Receipt Jumber 5822/CH/19-20	Amount (INR) 775	Payment Mode Online	Transaction Number 10018998433	Payment Date 03/13/2020	e Remark	
MP/46822/CH/19-20 BBMP/46822/CH/19-20 775 Online 10018998433 00/10/2020 2:53:25 PM No. Head Amount (INR) Remark 1 Scrutiny Fee 775 -								
WNER								
IGNATU WNER' IUMBEF RPURU	JRE SADE R&C SHOTHA Bangaloi	DRESS CONTAC AM No: 26 re No: 26 ,	WITH CT NUN 5, 'D' Block 'D' Block,	1BER: K, K.P .				
	RVISOF S #502, S AYATHR	R 'S SI S <mark>mr Ast</mark> R <mark>inagar</mark>	GNATU	RE TMENT, 5	TH	\$	f	
6, 'D' BLC	WING T	HE PROF		ESIDENTI <i>I</i> IGALORE.				
1-24-26. DRAWING TITLE : 451119416-13-03-2020 02-46-02\$_\$S R PURUSHOTHAM								
SHEET	_	LE :	02-46-0	2\$_\$S				



This is a system generated drawing as per the soft copy submitted by the Architect/ License Engineer